

E R EVOLUTION CONTINUES: ME FOR TOMORROW'S WORLD

SW



20*

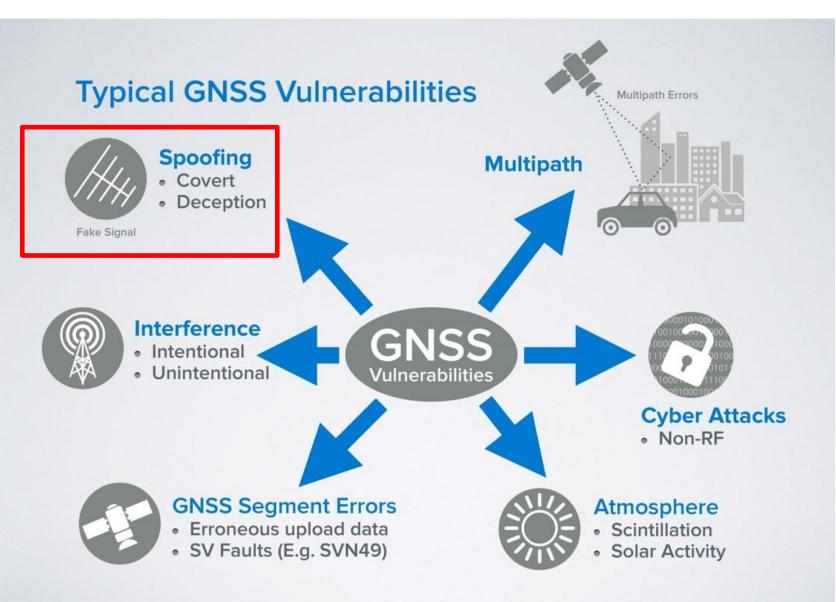


Time-Spoofing of GNSS Receivers: Lessons Learned and Mitigation

By Guy Buesnel, CPhys, FRIN Spirent Communications, June 2018

Real world threats to GNSS

Impacting Time and Position





GPS Spoofing – emergence as real threat



Pokémon GO… When gamers discovered spoofing…..



2* Follow

When you're too lazy to hatch your own eggs in #PokemonGo

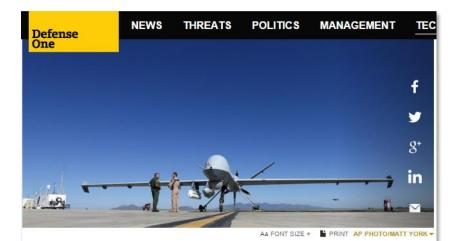






Six weeks from primitive to Sophisticated....

GPS Spoofing – emergence as real threat



DHS: Drug Traffickers Are Spoofing Border Drones

DECEMBER 17, 2015 BY PATRICK TUCKER The homeland security agency, and local law enforcement as well, are looking to harden its drones against attack, but that comes at a price. Homeland */ Technology *

The drug cartels aren't just buying golden Uzis anymore. As the U.S. Customs and Border Protection agency, or CBP, has upped its drone patrols along America's Mexican border, narcotics traffickers have responded with expensive technology of their own.

Reported in press 17th December 2015

- Highlighted attempts to jam and spoof drones patrolling US/Mexico border
- Attempted GPS spoofing in the real world reported for the very first time
- Criminals using technology to attempt to disrupt GNSS

SPIREN

Spoofing – Real world reports from 2017

DEFCON 25, August 2017, Caesar's Palace

- How to spoof NTP using a programmed SDR
- Masterclass in Time based one time password (TOTP) manipulation using time spoofing
- Spoofing GPS signals indoors is easy
 - GPS enabled equipment will often acquire the first signals it receives




SPIREN

```
September 2017 – ION GNSS+, Portland Convention Centre, Oregon
```

- Thursday 28th September Multiple incidents of smartphones erroneously indicating incorrect time and position as reported by numerous users
- Time in the past, position showing as somewhere in Europe

Logan Scott has published an analysis of the event – Spoofing Incident Report: An Illustration of Cascading Security Failure – in Inside GNSS





Spoofing – Real world reports from 2017

- One kind of phone more affected than other brands/types
- Carriers included all the majors
- Whilst there was no GPS signal in the exhibition hall, there was cellular coverage and many wi-fi points
- Clues to smart phones that the leaked signals were not authentic
 - Large date/time shift
 - Large location shift (several thousand miles)
- Relatively unsophisticated attack but numerous devices affected
- Spoof date/time was 12 January 2014 where devices accepted this data,

this caused problems with data (email, text messages, etc)

Spirent Communications



Spoofing – Detection/Mitigation strategies

- Risk Assessment vital to identify most cost effective strategies based on quantitative data
- Improved Antenna Technologies can make a big difference
- Processing (some of the ways to detect a spoofer)
 - Monitor power levels
 - Monitor own position
 - Look for code/carrier range changes or inconsistency
 - Navigation data analysis
 - Jump detection

Spirent Communication:







GPS Spoofing "...so it is now party trick simple and cheap - This is the big game changer from the past" – "Karit", Defcon 25, 2017

".....NMEA is simply text over rs232. If you plug a terminal into your AIS transmitter you can tell people anything you like. A lot simpler than interfering with GPS." -

Unknown contributor, Schneier On Security blog...



Cyber-Security Considerations for GNSS

"Attack Surface"

SPIRENT

- GNSS solutions utilise existing computing technologies
 - Many GNSS receivers run embedded operating systems (VxWorks, Linux etc.)
 - User interface, logging & alerting components run on "off the shelf" hardware & operating systems (embedded computers & processors, mobile devices, Windows, Android etc.)
 - Communication protocols such as TCP/IP, USB and RS232 move data between devices.
 - The Internet, Local & Wide Area Networks provide access to remote systems & data sources.



Image Courtesy of Pakwheels



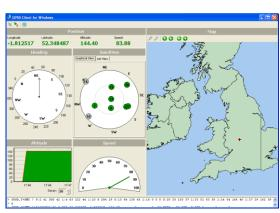
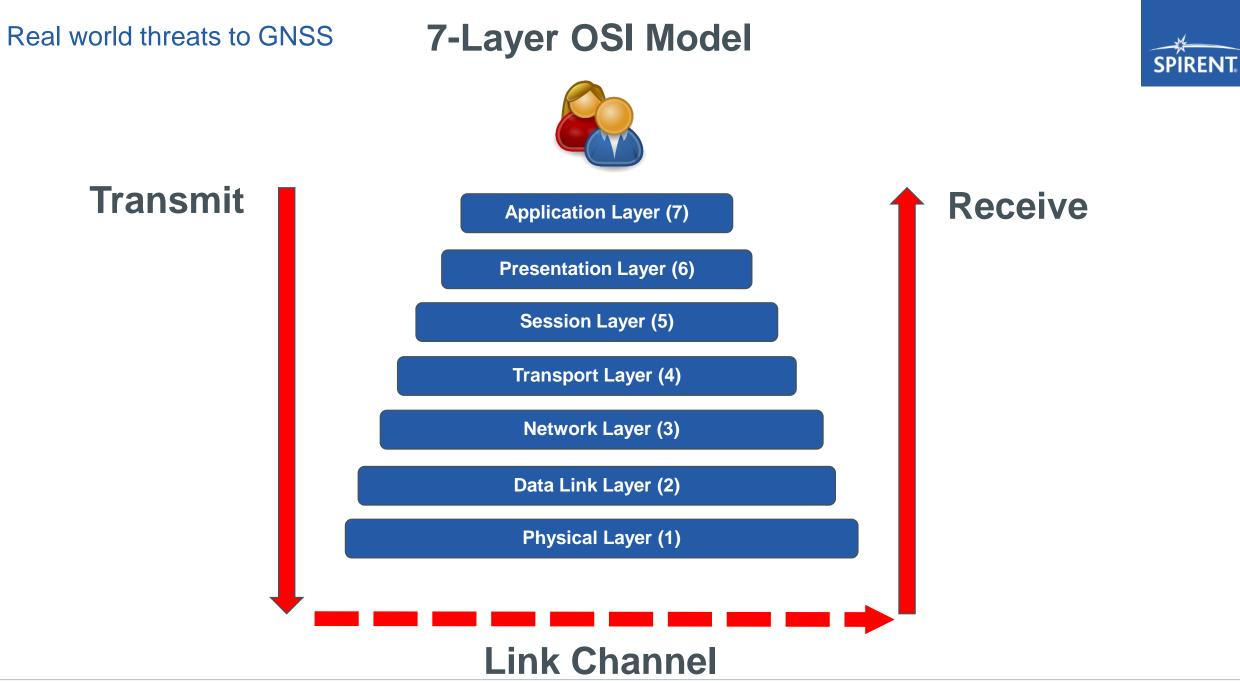


Image Courtesy of Logical Genetics

Image Courtesy of Adaptek Automation Technology



Cyber-Security Considerations for GNSS

Firmware Attacks

- Malicious modification of code running on embedded devices within GNSS components e.g. microcontrollers, Field
 Programable Gate Arrays (FPGAs) etc
- Applies to layers 1 & 2, but also other layers if the device is responsible for networking, user interfaces etc.
- Can be triggered in much the same way as Hardware Trojans.
- Difficult to detect, as firmware is usually inaccessible to the user
- Mitigations code signing / secure boot features, code reviews and verification





Cyber-Security Considerations for GNSS

Hardware Attacks

- Attacking the low-level electronic components of a GNSS system (layers 1 & 2).
- "Hardware Trojan" malicious modification of electronic components. Usually triggered once a pre-defined condition is reached, or a signal received.
 - Manipulation of data travelling on electrical busses i.e. spoofing, packet injection etc.
 - Preventing communication between legitimate components i.e. Denial of Service (DoS)
 - Leaking of sensitive information via radio or other signals.
- Difficult to detect requires visual inspection or forensic analysis.
- Mitigation tamper evident seals, sourcing electronic components and devices from reputable manufacturers, inspection of manufacturing processes.



Spoofing navigation data




Image courtesy Arduino online forum: https://forum.arduino.cc/index.php?topic=78774.0 SPIRENT

Spoofing navigation data

Other NMEA Sentences include:-

- AAM Waypoint Arrival Alarm
- ALM Almanac data
- APA Auto Pilot A sentence
- APB Auto Pilot B sentence
- BOD Bearing Origin to Destination
- BWC Bearing using Great Circle route
- DTM Datum being used.
- GGA Fix information
- GLL Lat/Lon data
- GRS GPS Range Residuals
- GSA Overall Satellite data
- GST GPS Pseudorange Noise Statistics

- GSV Detailed Satellite data
- RMB recommended navigation data for gps
- RMC recommended minimum data for gps
- RTE route message
- TRF Transit Fix Data
- STN Multiple Data ID
- WCV Waypoint closure velocity (Velocity Made Good)
- WPL Waypoint Location information
- XTC cross track error
- XTE measured cross track error
- ZTG Zulu (UTC) time and time to go (to destination)
- ZDA Date and Time



Spirent experiences

Issues seen in user equipment



- Premature implementation of Leap Second Events
- Week Number Rollover- next one due in April 2019 (Modulo 1024 number)
- April 2014 GLONASS outage, corrupt ephemeris data
- Jan 2016 GPS timing errors due to incorrect ICD implementation in many GPS receivers (BBC DAB transmitters affected)
- Bit error events
- Sky obscuration
- Poor antenna installation
- Cross-over locations
- Dateline, equator, poles
- Spoofed signals (lack of detection, acceptance of incorrect pseudoranges and/or nav data)
- Interference (output of misleading data in band and out of band)
- Atmospherics some effects in UK during event in 2015 affected telecoms transmitters
- RF related
- Non-RF related

Spirent Positioning and Timing Insights

- SPIRENT
- Often not enough testing is conducted up-front and with many scenarios, live sky testing is not sufficient..
- Risk Assessment and knowledge of your operating environment is essential

Build security into the design of timing systems right from the start

- There is a need to responsibly create awareness in many application segments
- "GPS is more computer than radio"; "GPS Receivers lack cyber resilience. This is a National Issue." - Harold ("Stormy") Martin, National Co-ordination office for Space based PNT






Image courtesy vinnews.com





Image courtesy "The Brofessional"






Image courtesy "New York Daily News)









Thank you for listening

guy.buesnel@spirent.com

http://www.spirent.com/Solutions/Robust-PNT

Acknowledgements: My colleague David Smith for providing expert Cyber-Security knowledge, David Robinson (AKA "karit",) ZX Security, for material on Spoofing NTP time

in Join the GNSS Vulnerabilities group on Linked In to find out more about GNSS jamming and spoofing